

Title: Primary Schools Designated Areas

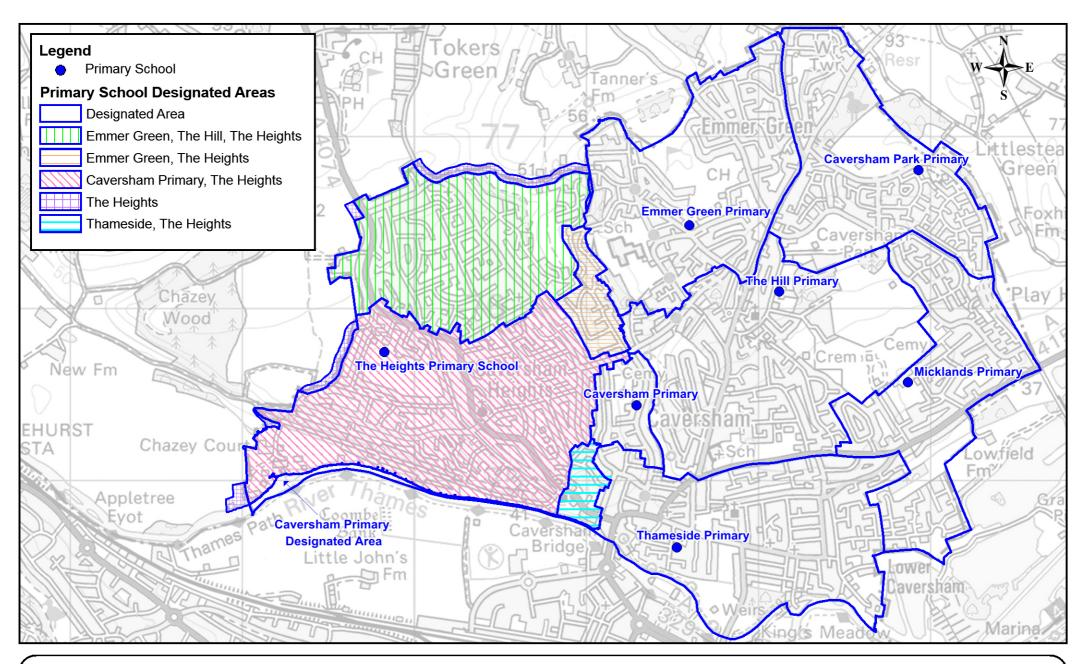
Central and East Reading

Drg.No.: GIS00015 Date: 09/08/2018 Scale at A4: 1:18500

Produced by GIS & Mapping Services Ref:7223 - G:\Mapinfo\Data\Client datasets\Education & Community\School Admissions\updated primary schools\designated areas maps







Title: Primary Schools Designated Areas

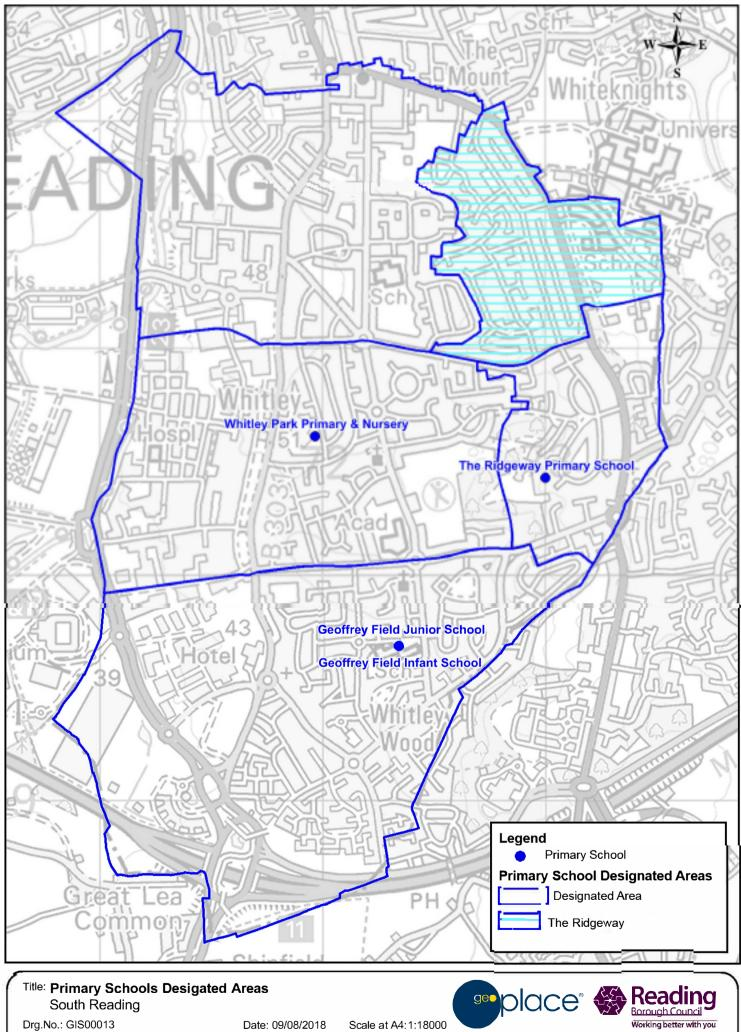
North Reading

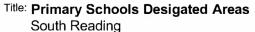
Drg.No.: GIS00012 Date:27/07/2020 Scale at A4: 1:22,000

Produced by GIS & Mapping Services Ref: G:\MI\D\CD\Ed&Comm\School Admissions\updated primary schools\designated areas maps



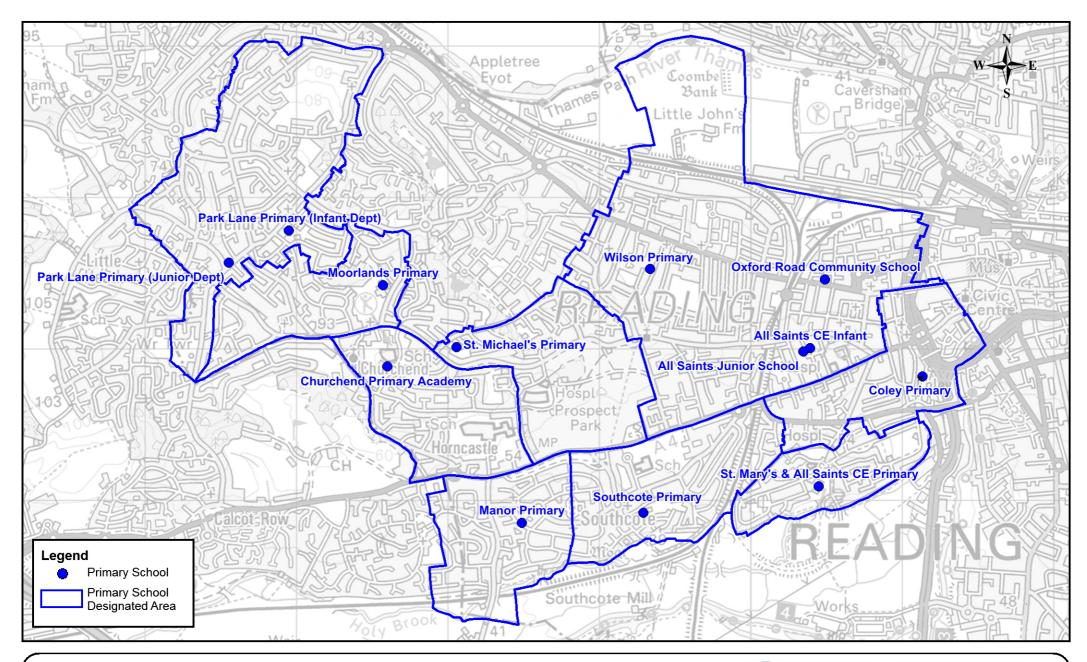






Drg.No.: GIS00013 Date: 09/08/2018 Scale at A4:1:18000

Produced by GIS & Mapping Services Ref: G:\MI\D\CD\Edu & Commu\School Admissions\updated primary\designated



**Title: Primary Schools Designated Areas** 

West Reading

Drg.No.: GIS00014 Date: 09/08/2018 Scale at A4: 1:25000

Produced by GIS & Mapping Services Ref:7223 - G:\Mapinfo\Data\Client datasets\Education & Community\School Admissions\updated primary schools\designated areas maps



